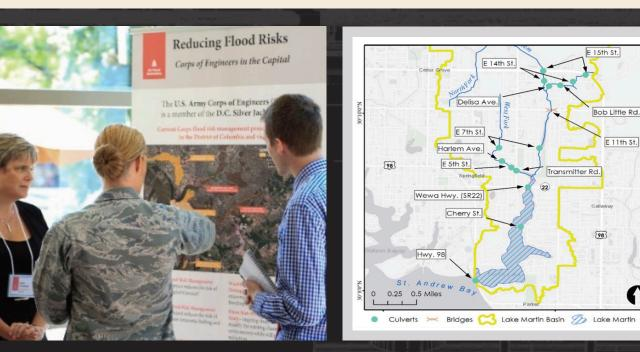
FROM PLANNING WITH USACE TO IMPLEMENTATION WITH OTHERS

Stephanie Bray, NFRMP & FPMS PM Karl Kerr, NAB Kim Warshaw, MVP

JULY 13, 2023 3:45-4:45 PM EDT





E 11th St.


98



US Army Corps of Engineers **U.S. ARMY**

FEDERAL FLOOD RISK MANAGEMENT RESOURCES DATABASE


Stephanie Bray National NFRMP and FPMS Program Manager





78

Use this web tool to search for federal flood risk management resources. Filter by applicant type, flood risk lifecycle phase, assistance type, and/or federal agency.



Privacy and Security

https://fedfrmtool.sec.usace.army.mil

Search



WHO ARE YOU SEEKING **ASSISTANCE FOR?**

□ Business

□ Individual/Household

□ Local Government

□ State Government

Tribal

WHAT PHASE AND/OR ASSISTANCE **TYPE APPLIES?**

Select Phase(s)

□ Preparing for Flood Response

□ Recovering from a Flood

□ Reducing Flood Risk (Mitigation)

Responding to Current Flooding

Select Assistance Type(s)

Data & Tools

Financial Assistance

□ Technical Assistance

Filter by Agency

All Agencies

×

View the full resource list

Export the full resource list: Excel | PDF



Use this web tool to search for federal flood risk management resources. Filter by applicant type, flood risk lifecycle phase, assistance type, and/or federal agency.



Search Resources About this Tool

Contact Us Help

Search Keyword Search

WHO ARE YOU SEEKING ASSISTANCE FOR?

- \Box Business
- □ Individual/Household
- Local Government
- \Box State Government
- 🗆 Tribal

WHAT PHASE AND/OR ASSISTANCE TYPE APPLIES?

Select Phase(s)

- \Box Preparing for Flood Response
- □ Recovering from a Flood
- Reducing Flood Risk (Mitigation)
- □ Responding to Current Flooding

Select Assistance Type(s)

- 🗆 Data & Tools
- Financial Assistance
- \Box Technical Assistance

Relevant Resources

13 relevant resources:

<u>Building Resilient Infrastructure and Communities (BRIC) (FEMA)</u>

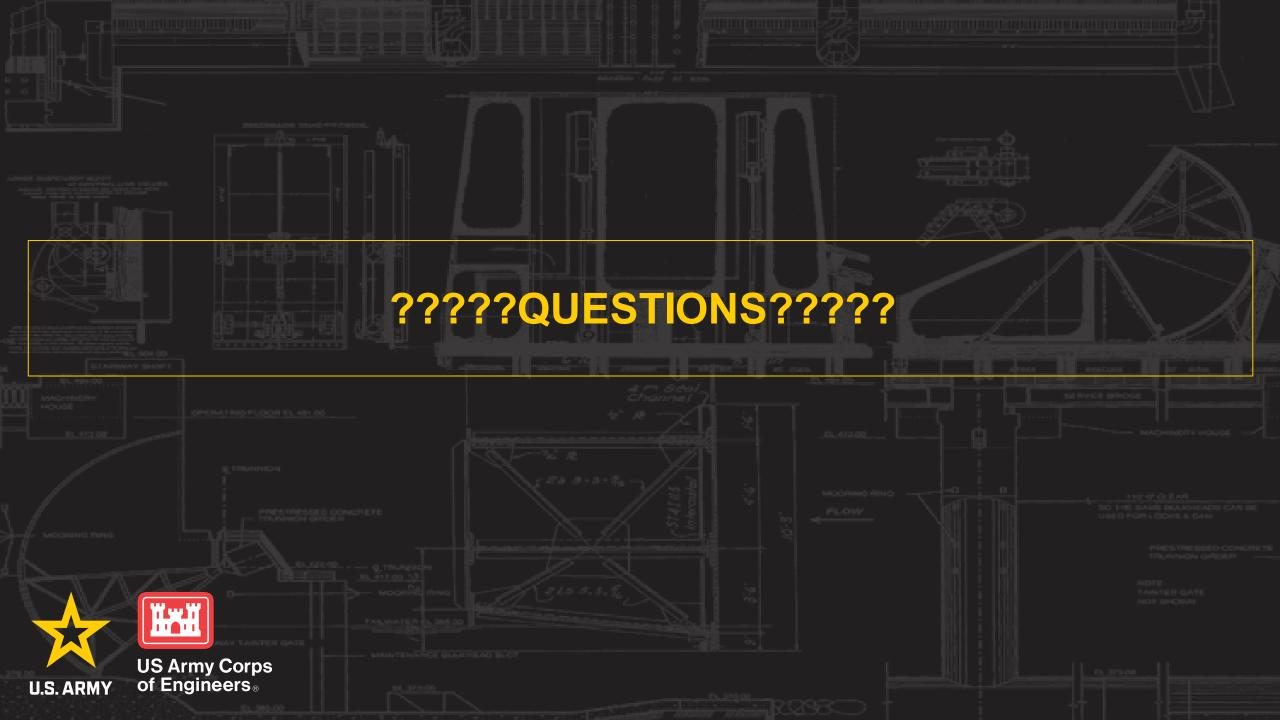
Federal Emergency Management Agency

Building Resilient Infrastructure and Communities (BRIC) will support states, local communities, tribes and territories as they undertake hazard mitigation projects, reducing the risks they face from disasters and natural hazards. BRIC is a new FEMA pre-disaster hazard mitigation program that replaces the existing Pre-Disaster Mitigation (PDM) program. The BRIC program guiding principles are supporting communities through capability- and capacity-building; encouraging and enabling innovation; promoting partnerships; enabling large projects; maintaining flexibility; and providing consistency.

• Continuing Authorities Program (USACE)

U.S. Army Corps of Engineers

Authorizes feasibility study and construction for relatively small projects; usually requires no further congressional authorization to proceed to construction. *Emergency Stream Bank and Shoreline Protection (Section 14, Flood Control Act of 1946, as amended) - Allows emergency stream bank and shoreline







VALLEY BRANCH WATERSHED DISTRICT FLOOD MITIGATION PLANNING STUDY

Background:

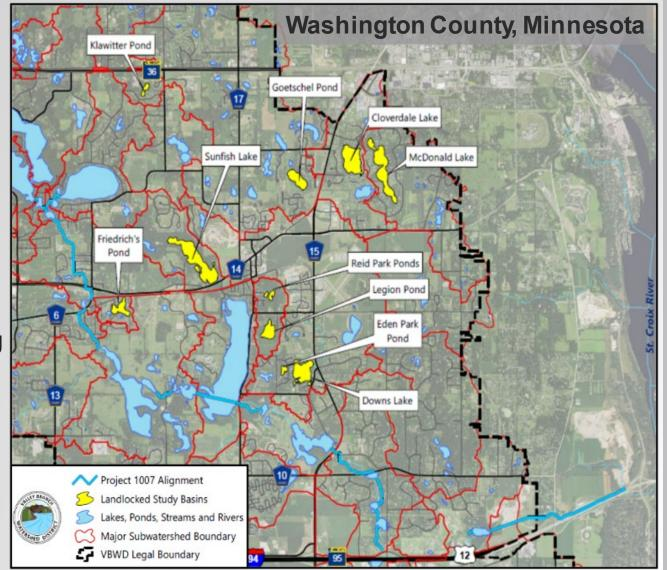
- Study area includes nine landlocked basins in Lake Elmo, MN
- Some waterbodies have excessive nutrients
- 2010-2020 is the wettest on record in county since 1891, resulting in record water levels in the VBWD
- Required emergency pumping to protect homes, roadways and sewage systems

Purpose:

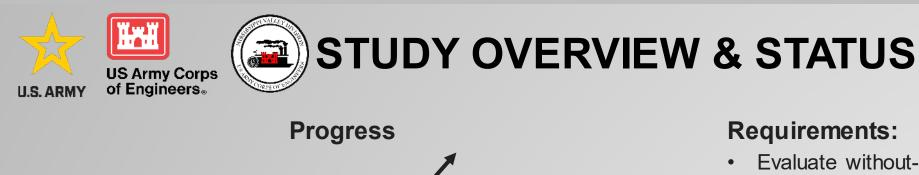
- Assess cost-benefit of water level management options for nine landlocked basins at risk for flooding
- Identify and assess alternatives to manage highwater conditions to protect critical infrastructure

Goal:

 For the sponsor to recommend the high-water level management strategy for each basin based on this analysis



82



- Planning Study Report (APR – SEP 2023) Alternatives Analysis & Cost Estimates (MAR - JUL 2023) **Climate Assessment** (MAR - JUL 2023) Flood Risk Analysis / Do Nothing Evaluation (MAR – APR 2023)
 - Conditions Modeling (9 Basins) (OCT 2022 – MAR 2023)
- Critical Structure Surveys Completed (57 Homes) (APR - OCT 2022)

Drainage Infrastructure Surveys Completed (JAN 2022)

Bathymetric Surveys Completed (OCT & NOV 2021)

FCSA Executed (16 JUL 2021)

Requirements:

- Evaluate without-project conditions to establish baseline of damages if no actions are taken
- Identify up to three alternatives including a combination of proposed pumped outlets and nonoutlet from the basins
- Alternatives •
 - Develop planning-level costs
 - Summarize water quality benefits and impacts



MVP Survey Team completing Drainage Infrastructure Surveys (January 2022)



- Ongoing stakeholder engagement to determine recommended alternatives to continue through report completion in September 2023
- Depending on the recommended alternative, VBWD could pursue:
 - MnDNR Flood Damage Reduction Grants
 - Minnesota Pollution Control Agency Grants
 - Minnesota Board of Water and Soil Resources Grants

Project Sponsor: "Having a comprehensive study like this to support a recommended solution helps with pursing and securing grant funding for project implementation."

